## Advanced SRV® Target Directional

Conscious Mind Instructions: Print out this Advanced SRV session template. Fill out this page completely. This page will be page 1 of your session. Put this directional page in front of the rest of your session when you are done. Choose your own target coordinates and enter them in the space provided.

Subspace Mind Instructions: Your perception of this target corresponds only with the explicit contents of the target definition for this session as given to the viewer for closing this session. Perceive the target only as it exists as defined by the closed system of the viewer closing this session.

Target coordinates:	0106/93	1
	1	

Session Number:

Experiment Number: \_\_ N/A-

**DATA TYPE:** 


NAME: Aziz Brown

**MONITORING** 

LEVEL:

ES- OK AP- Airplane/ Jet

DATE: 12 Aug. 2015
TIME: 6:40 pm



0106 9317



- IL: Energetics
- A: Hard Movent

- B: Energ etics
- IL: Mountain
- A: Semi-Hard Natural

B: Mountain

0106 9317

- IL: None
- A: Curving downwards, peaking,

  A: Curving downwards, curving haden Man made
- B: No B

0106 9317

IL: Mountain

A: Vertical upwards, peaking, 510pg down wards, Sloping up wards, andle, Slopiny downwords curry over

2. Movement

3. Static

4. Simplex

D-ISS

B: Mountain

D-Jeep

C: Dark No Base Surface Metal Vertical Surface D-Forest

D-Military

Vehicle

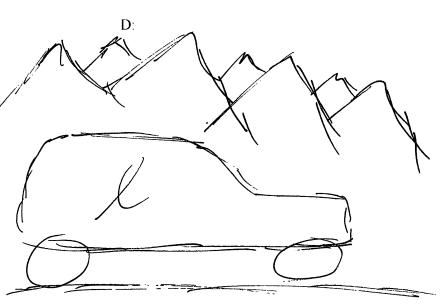
Subjects inside No interesting smells Multiple Subjects Wings/Protrusions

Base Surface Rumbliy Sound Movent


Structures/Objects around Wehiche Blue Sky

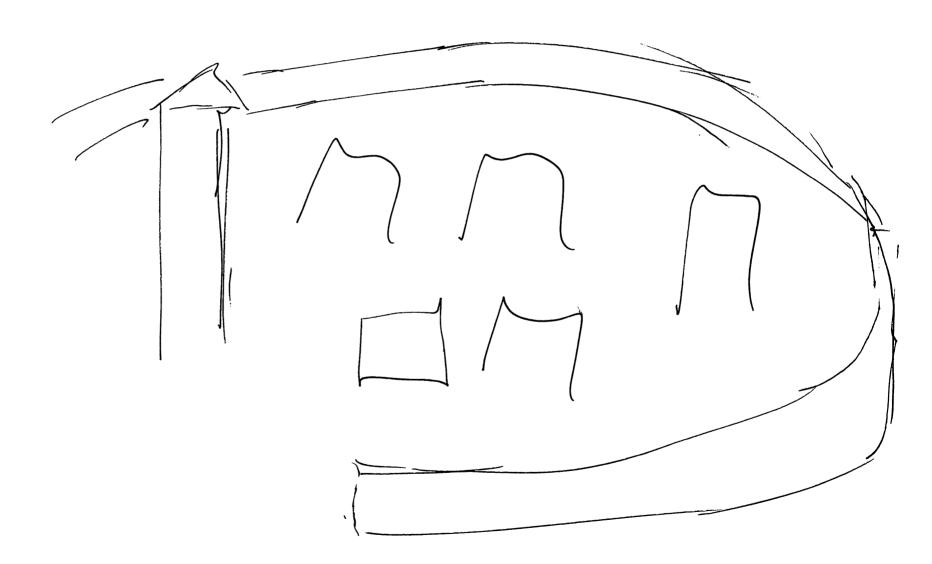
Claud Dy harmics (Subject inside Vehrele

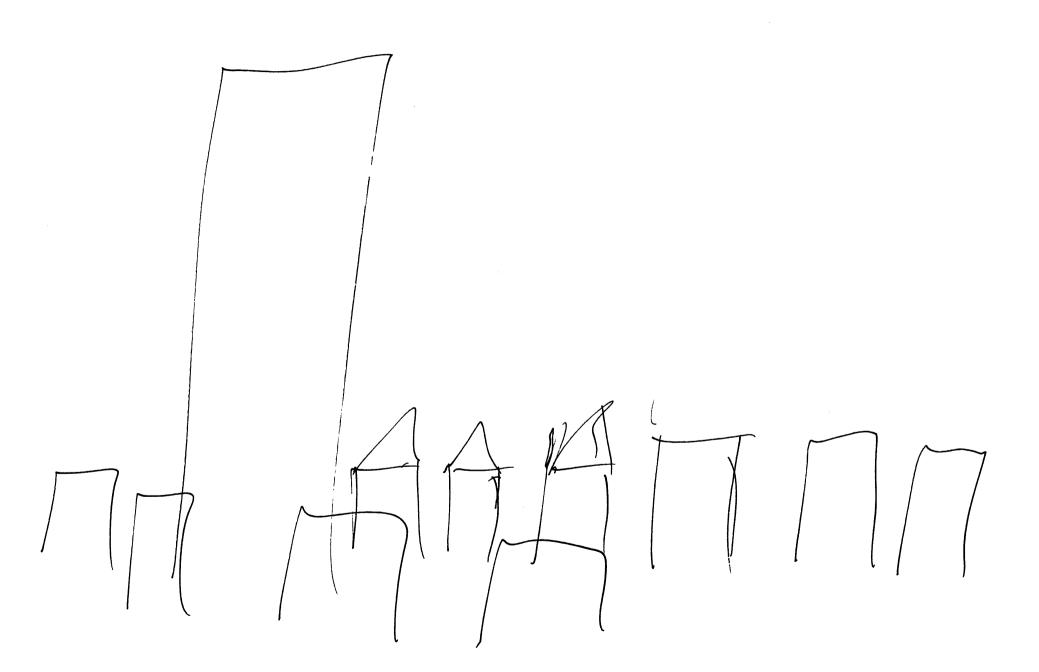
Mountain The Irregular Topography



F5-1







E:

D-Air Trassic Control Town

m4 50'

m4: One Tall Structure, Vehicles, Structures

m3 Immediately above ITL

m3: Dry, Satists, Structures, Multiple Structures

m2 Ideogram/Target

Location (ITL)

m2: Structures, Subjects, Vehicle

m1\_\_\_\_\_\_Linches

m1: Dark, Hard, Surface

D-PDK Airport

(Distance) below ITL

F:

p1: Space, Path/Rond/Clearly, Structures D-Fence p2: Structure, Subjects

p3: Verticle Structure, Similar Structures as in P2

p4: Mountains, Verticle Structure, Structures

ps: Foliage, irregular to pography

ITL 24hs before Target Time ITL after Target Time

G:

11: Structures, Subjects

D-Chernobyl

12: Structures urban, city

13: Damaged Structures

IL: Mountain

A: Sloping upwerfeaking, Sloping downwards curving under, curving under, curving over sloping upwards


- 1. Hard
- 2. Men-mode
- 3. Static
- 4. Simplex

B: Mountain

D-WTC Sept. 11th

C: Gray Wot-The word City/urban landscape Many Structures few subjects outside tall structures Few really tall Structures Vehicles Vehicle in air Blue Sky with Cloud Dy hamizs

Remote-Viewing Target: The collapse of Building 7 of the World Trade Center during the 9/11 event in New York City on 11 September 2001.



Source of photo: Wikipedia Commons on 27 July 2015